## Stromboli

Stromboli is located in Italy.

Its highest point is 924m high.

The volcano has erupted throughout the 20<sup>th</sup> century.

As long as there are historical records, Stromboli has been constantly active.

It is famous for its normally small, but regular explosions.

At night its eruptions are visible from far away so it is known as the "Lighthouse of the Mediterranean".







Did You Know...? Stromboli has an eruption cycle of 20 to 30 minutes.

Photo courtesy of giopuo, firnt, island of volcanoes (@flickr.com) - granted under creative commons licence - attribution



Mount Fuji is located in Japan.

Its highest point is 3776m high.

Fuji last erupted in 1707.

This volcano is the highest volcano, it has the highest peak in Japan and is considered one of the three holy mountains.

Mount Fuji is an important element in Japanese art.







Did You Know...?

More than 200 000

people climb to the top of the Mount

Fuji every year.

Photo courtesy of Manish Prabhune, midorisyu (@flickr.com) - granted under creative commons licence - attribution









# Ojos del Salado

Ojos del Salado is located on the Argentina-Chile border.


Its highest point is 6893m high.

Nevados Ojos del Salado is the world's highest active volcano.

It has two summit peaks of the same height.

It last erupted around 1300 years ago.

We don't know if it will erupt again, if at all, as we don't have a record of eruptions to work out the eruption cycle.





Did You Know...? In the daytime it can get to 17°C and drop to -15°C at night!

Photo courtesy of giopuo, flrnt, island of volcanoes (@flickr.com) - granted under creative commons licence - attribution

## Mauna Loa

Mauna Loa is one of five volcanoes that form the Island of Hawaii (the US state) in the Pacific Ocean.

Its highest point is 4170m high.

Mauna Loa rises from the sea floor, and its height from its base to its summit is 9170m. This is greater than the height of Mount Everest.

It last erupted in 1984 and since the 1840s it has erupted at least 30 times.

It erupts every 5 to 30 years.

Mauna Loa means 'long mountain' in Hawaiian.





#### Did You Know...?

It is the world's largest active volcano if you include the portion that lies beneath the sea!

Photo courtesy of skyseeker, LaurenBacon (@flickr.com) - granted under creative commons licence - attribution









# Mount Vesuvius

Mount Vesuvius is located in Italy.

Its highest point is 1281m high.

Mount Vesuvius last erupted in 1944.

The most famous eruption happened in AD79. Mount Vesuvius erupted for more than 24 hours, completely burying the nearby city of Pompeii.

Over 3 million people live in the immediate area of Mount Vesuvius. More people live dangerously close to it than to any other volcano in the world.





Did You Know...?
It has erupted over
50 times during the
last 2000 years.

Photo courtesy of mitchyk, mcosta1973 (@flickr.com) - granted under creative commons licence - attribution

# Cuality Standard Approved

# Mount Pinatubo

Mount Pinatubo is located in the Philippines.

Its highest point is 1486m high.

It last erupted in 1993.

Its eruption on 15th June 1991 was one of the largest volcanic eruptions of the 20th century. It reduced the summit height from 1745m to 1486m.







Did You Know...?
The eruption
formed a crater
lake called

Lake Pinatubo.

Photo courtesy of NASA Goddard Photo and Video, Pia Obieta (@flickr.com) - granted under creative commons licence - attributio





# Mount St. Helens

Mount St. Helens is located in the United States.

Its highest point is 2549m high.

It last erupted in 2008. Before that, an eruption in 2005 created an 11 000m plume of ash and steam.

The volcanic eruption caused by this volcano on May 18th 1980 destroyed 250 homes and 185 miles of highway.





#### Did You Know ...?

Mount St. Helens is fairly young because it formed only 40 000 - 50 000 years ago.

Photo courtesy of mitchyk, mcosta1973 (@flickr.com) - granted under creative commons licence - attribution





# Mount Tambora

Mount Tambora is located in Indonesia.


Its highest point is 2850m high.

It last erupted in 1967.

On 10th of April 1815, Tambora produced the largest eruption known on the planet during the past 10 000 years.







Did You Know...? After the 1815 eruption, global temperatures decreased.

Photo courtesy of Jialiang Gao, paulzpicz, felixdance (@flickr.com) - granted under creative commons licence - attribution





Volcanoes

### Mount Etna

Mount Etna is located in Sicily, Italy.

Its highest point is 3330m high.

It is Europe's highest and most active volcano.

It last erupted in 2018.

Mount Etna has the longest recorded history of eruptions; its eruptions have been documented since 1500 BC.

Mount Etna is popular with tourists, who climb or ski on the mountain.
Local people often call Etna 'Mongibello' meaning 'beautiful mountain' in Italian.





Did You Know...?
The word 'volcano' comes from the Roman God of metalwork and fire, Vulcan.

Photo courtesy of NASA Goddard Photo and Video, gnuckx (@flickr.com) - granted under creative commons licence - attribution





# Taal Volcano


Taal Volcano is located in the north of the Philippines, Asia.

Its highest point is 311m high.

It is the second most active volcano in the Philippines with 33 historical eruptions.

It last erupted in 1977 and usually erupts every 1 to 30 years.







Did You Know...?

It is largely filled
by Lake Taal, which
only lies 3m above
sea level!

Photo courtesy of TheCoffee (Mike Gonzalez), therealbrute, Maliz Ong (@flickr.com) - granted under creative commons licence - attribution





## Katla

Katla is located in Iceland.

Its highest point is 1512m high.

It has an eruption cycle of 50 to 100 years.

Katla is one of Iceland's most dangerous volcanoes. Eruptions cause flooding as it is located under an icecap.

It has not erupted violently for 98 years, although there may have been small eruptions that did not break the ice cover.

The last eruption to break through the ice cap occurred in 1918.





Did You Know...? 20 eruptions have been documented between 930 and 1918.

#### Photo courtesy of fridgeirsson (@flickr.com) - granted under creative commons licence - attribution



Kilauea is located on the Island of Hawaii (the US state) in the Pacific Ocean.

Its highest point is 1222m high.

It has been erupting continuously since 1983. In this period, it has destroyed more than 200 houses, produced lava covering 100km², and has created a new coastline on the island. Its last eruption occurred in May 2018.

Kilauea is the youngest and most active Hawaiian shield volcano above sea level.

Mount Kilauea Volcano is the home of Pele, the Hawaiian volcano goddess.





Did You Know...?
Kilauea covers

about 14% of the land area of Big Island.

Photo courtesy of Songster09, U.S. Geological Survey (@flickr.com) - granted under creative commons licence - attribution









# Mount Merapi

Mount Merapi is located in the south of Indonesia.

Its highest point is 2968m high.

It last erupted on 11th May 2018 and erupts every few years.

It is the most active volcano in Indonesia and has erupted regularly since 1548.

Mount Merapi is considered sacred by local people who believe a supernatural kingdom exists atop Merapi. Every year a priest climbs to the top to make an offering.





Did You Know...? Mount Merapi means 'Mountain of Fire'.

Photo courtesy of smagdali, coolinsights (@flickr.com) - granted under creative commons licence - attribution



# Mount Rainier

Mount Rainier is located in the United States.

Its highest point is 4392m high.

It is Washington's highest mountain.

It is a large stratovolcano and there are more than 20 major glaciers on it.

It last erupted in 1894.







Did You Know...?

Mount Rainier has many small high-frequency earthquakes, often occurring on a daily basis.

Photo courtesy of brewbooks, Wanna Be Creative (@flickr.com) - granted under creative commons licence - attribution





# Santa Maria

Santa Maria is located in Guatemala, just south of Mexico.

Its highest point is 3772m high.

It has been continuously erupting since 1922 and its most recent eruption was on 22<sup>nd</sup> August 2013.

The eruption of Santa Maria Volcano in 1902 was one of the three largest eruptions of the 20th century and one of the five biggest eruptions of the past 200-300 years.





Volcanoes



Did You Know...?
Its currently active dome is called
Caliente ('hot' in Spanish).

Photo courtesy of Alefarfan, nmarritz, CHeitz (@flickr.com) - granted under creative commons licence - attribution

## Krakatoa

Krakatoa is located in Indonesia.

Its highest point is 813m.

It last erupted on 22<sup>nd</sup> December 2018.

The famous eruption of 1883 generated the loudest sound ever reported in history. It was heard as far away as Perth in Australia (around 1930 miles away).







Did You Know...?
The 1883 eruption destroyed two thirds of the island of Krakatoa.

Photo courtesy of NASA Goddard Photo and Video, buitenzorger (@flickr.com) - granted under creative commons licence - attribution





# Cotopaxi

Cotopaxi is located in central Ecuador.

The highest point is 5911m high making it one of the world's highest volcanoes.

Cotopaxi last erupted in August 2015 but its most recent large eruption occurred in 1904.

The upper part of the mountain is permanently covered in snow.





#### Did You Know...?

During an eruption in 1877, volcanic mudflows called lahars travelled for more than 60 miles!

## Mount Ruiz

Mount Ruiz is also known as Nevado Del Ruiz and is located in central Colombia.

Its summit stands at 5279m tall

Eruptions have been infrequent but destructive. An eruption on 13<sup>th</sup> November 1985 caused a mud flow that killed thousands of people. Ruiz began stirring nearly a year before it erupted

In 2016, an earthquake occurred under the volcano and it ejected occasional ash emissions.







# Did You Know...? People who live near Mount Ruiz call it 'the Sleeping Lion' because it was dormant for nearly 150 years before 1985.







